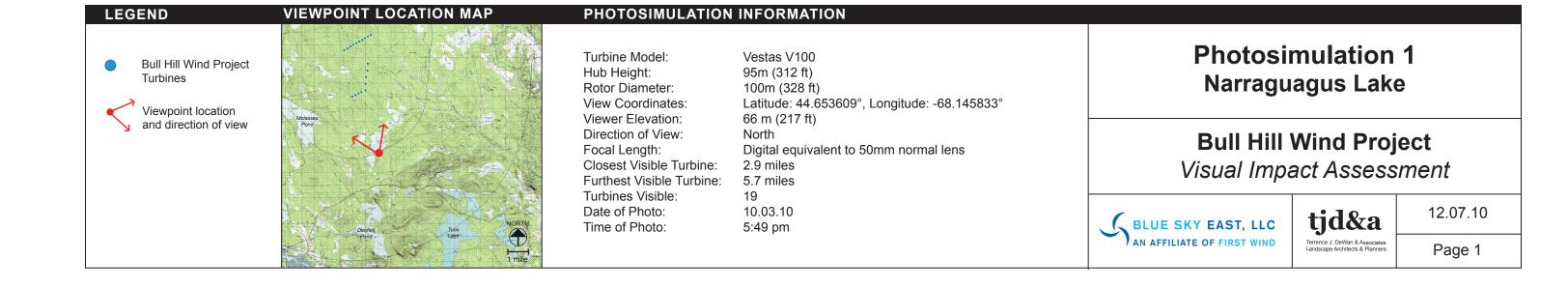


Photosimulation 1A: Panoramic view looking northwest to northeast from near 'Chez Vent', a point of land on the southeastern portion of Narraguagus Lake in T9 SD, toward the proposed Bull Hill Wind Project.





Existing Conditions: Normal view looking north from Narraguagus Lake. Viewer should hold this image, when printed at 11" x 17", approximately 21" from eye to replicate actual view.

Narraguagus Lake
Existing Conditions



Photosimulation 1B: Normal view looking north toward the proposed Bull Hill Wind Project from Narraguagus Lake. All 19 turbines would be visible from this location at distances of 2.9 to 5.7 miles. Viewer should hold this image, when printed at 11" x 17", approximately 21" from eye to replicate actual view.

Narraguagus Lake
Photosimulation 1



Photosimulation 2A: Panoramic view looking northwest to northeast from Tunk Mountain in T10 SD toward the proposed Bull Hill Wind Project. This view is from the middle peak of Tunk Mountain and is approximately 71 degrees wide. The turbines will be seen over 22 degrees of the total view. The majority of the views from Tunk Mountain are to the south, toward Mount Desert Island.

Saddleback Ridge Wind Project Turbines Viewpoint location and direction of view Viewpoint location of view

PHOTOSIMULATION INFORMATION

Turbine Model: Vestas V100
Hub Height: 95m (312 ft)
Rotor Diameter: 100m (328 ft)

View Coordinates: Latitude: 44.639671°, Longitude: -68.094190.°

Viewer Elevation: 352m (1155 ft)
Direction of View: Northwest

Focal Length: Digital equivalent to 50mm normal lens

Closest Visible Turbine: 4.9 miles
Furthest Visible Turbine: 7.2 miles
Turbines Visible: 19
Date of Photo: 10.03.10
Time of Photo: 4:08 pm

Photosimulation 2 Tunk Mountain

Bull Hill Wind Project *Visual Impact Assessment*



tjd&a
Terrence J. DeWan & Associates
Landscape Architects & Planners

12.07.10



Existing Conditions: Normal view looking northwest from Tunk Mountain. Viewer should hold this image, when printed at 11" x 17", approximately 21" from eye to replicate actual view.

Tunk Mountain Existing Conditions



Photosimulation 2B: Normal view looking northwest toward the proposed Bull Hill Wind Project from Tunk Mountain. All nineteen turbines would be visible from this location at distances of 4.9 to 7.2 miles. Viewer should hold this image, when printed at 11" x 17", approximately 21" from eye to replicate actual view.

Tunk Mountain
Photosimulation 2



Photosimulation 3A: Panoramic view looking northwest from the east peak of Black Mountain in T10 SD toward the proposed Bull Hill Wind Project. The turbines will be seen over 11 degrees of the 360 degree view. Five of the nineteen turbines will be within 8 miles of this viewpoint. Caribou Mountain is seen in the immediate foreground.

Saddleback Ridge Wind Project Turbines Viewpoint location and direction of view Viewpoint location and direction of view

PHOTOSIMULATION INFORMATION

Turbine Model: Vestas V100
Hub Height: 95m (312 ft)
Rotor Diameter: 100m (328 ft)

View Coordinates: Latitude: 44.587744°, Longitude: -68.106391.°

Viewer Elevation: 335m (1099 ft)
Direction of View: North-Northwest

Focal Length: Digital equivalent to 50mm normal lens

Closest Visible Turbine: 7.8 miles
Furthest Visible Turbine: 10.5 miles
Turbines w/in 8 miles: 5
Date of Photo: 10.04.10
Time of Photo: 5:07 pm

Photosimulation 3 Black Mountain

Bull Hill Wind Project *Visual Impact Assessment*

BLUE SKY EAST, LLC
AN AFFILIATE OF FIRST WIND

tjd&a
Terrence J. DeWan & Associates
Landscape Architects & Planners

12.07.10



Existing Conditions: Normal view looking north to northwest from the east peak of Black Mountain. Viewer should hold this image, when printed at 11" x 17", approximately 21" from eye to replicate actual view.

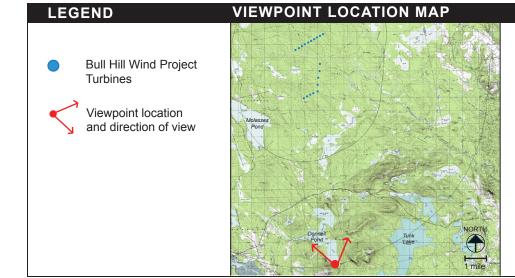


Photosimulation 3B: Normal view looking north to northwest toward the proposed Bull Hill Wind Project from the east peak of Black Mountain. Viewer should hold this image, when printed at 11" x 17", approximately 21" from eye to replicate actual view.

Black Mountain
Photosimulation 3



Photosimulation 4A: Panoramic view looking north from the southern end of Donnell Pond in T9 SD toward the proposed Bull Hill Wind Project. This viewpoint is approximately 0.4 miles northwest of Schoodic Beach. Five of the turbines will be within 8 miles of this viewpoint.



PHOTOSIMULATION INFORMATION

Turbine Model: Vestas V100
Hub Height: 95m (312 ft)
Rotor Diameter: 100m (328 ft)

View Coordinates: Latitude: 44.581341°, Longitude: -68.143634.°

Viewer Elevation: 40m (132 ft)
Direction of View: North

Focal Length: Digital equivalent to 50mm normal lens

Closest Visible Turbine: 7.8 miles
Furthest Visible Turbine: 10.7 miles
Turbines w/in 8 miles: 5
Date of Photo: 10.04.10
Time of Photo: 2:36 pm

Photosimulation 4 Donnell Pond - southern viewpoint

Bull Hill Wind Project *Visual Impact Assessment*



tjd&a
Terrence J. DeWan & Associates
Landscape Architects & Planners

12.07.10





Photosimulation 4B: Normal view looking north toward the proposed Bull Hill Wind Project from the southern end of Donnell Pond. Viewer should hold this image, when printed at 11" x 17", approximately 21" from eye to replicate actual view.

Donnell Pond - southern

Photosimulation 4



Photosimulation 5A: Panoramic view looking north from Donnell Pond in T9 SD toward the proposed Bull Hill Wind Project. This viewpoint is approximately 225' north of Cape Rosier. Portions of blades from four turbines will be visible within 8 miles of this viewpoint.

Turbines



LEGEND

Viewpoint location and direction of view

Bull Hill Wind Project

VIEWPOINT LOCATION MAP



PHOTOSIMULATION INFORMATION

Turbine Model: Vestas V100
Hub Height: 95m (312 ft)
Rotor Diameter: 100m (328 ft)

View Coordinates: Latitude: 44.595404°, Longitude: -68.148748°

Viewer Elevation: 36 m (119 ft)
Direction of View: North

Focal Length: Digital equivalent to 50mm normal lens

Closest Visible Turbine: 6.8 miles
Furthest Visible Turbine: 9.2 miles
Turbines w/in 8 miles: 4
Date of Photo: 10.11.10
Time of Photo: 10:11 am

Photosimulation 5 Donnell Pond - northern viewpoint

Bull Hill Wind Project *Visual Impact Assessment*

SBLUE SKY EAST, LLC
AN AFFILIATE OF FIRST WIND

tjd&a
Terrence J. DeWan & Associates
Landscape Architects & Planners

12.07.10



Existing Conditions: Normal view looking north on Donnell Pond. Viewer should hold this image, when printed at 11" x 17", approximately 21" from eye to replicate actual view.

Donnell Pond - northern
Existing Conditions

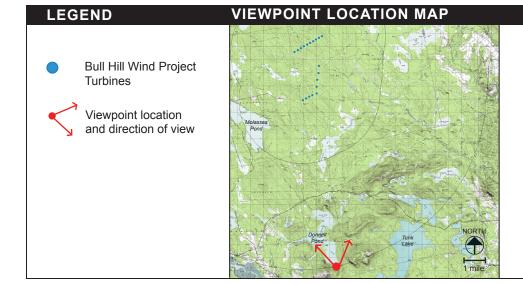


Photosimulation 5B: Normal view looking north on Donnell Pond toward the proposed Bull Hill Wind Project. Viewer should hold this image, when printed at 11" x 17", approximately 21" from eye to replicate actual view.

Donnell Pond - northern
Photosimulation 5



Photosimulation 6A: Panoramic view looking north from the western edge of Schoodic Beach on the southern shore of Donnell Pond in T9 SD toward the proposed Bull Hill Wind Project. Portions of blades from two turbines will be visible 8.01 and 8.06 miles from this viewpoint.



PHOTOSIMULATION INFORMATION

Turbine Model: Vestas V100
Hub Height: 95m (312 ft)
Rotor Diameter: 100m (328 ft)

View Coordinates: Latitude: 44.578736°, Longitude: -68.137017°

Viewer Elevation: 40 m (132 ft)
Direction of View: North

Focal Length: Digital equivalent to 50mm normal lens

Closest Visible Turbine: 8.01 miles
Furthest Visible Turbine: 8.06 miles
Turbines w/in 8 miles: 0
Date of Photo: 10.04.10
Time of Photo: 2:07 pm

Photosimulation 6 Donnell Pond - Schoodic Beach

Bull Hill Wind Project

Visual Impact Assessment



tjd&a
Terrence J. DeWan & Associates
Landscape Architects & Planners

12.07.10





Photosimulation 6B: Normal view looking north from Schoodic Beach on the southern shore of Donnell Pond toward the proposed Bull Hill Wind Project. Viewer should hold this image, when printed at 11" x 17", approximately 21" from eye to replicate actual view.

Donnell Pond - Schoodic Beach Page Photosimulation 6